

West Winch Housing Access Road ES Chapter 7: Archaeology and Heritage: Appendix 3: Geophysical Survey Report (SUMO 2023) Part 3 of 3 Document Reference: ncc/3.07.03

West Winch Housing Access Road

Environmental Statement Chapter 7: Archaeology and Heritage: Appendix 3: Geophysical Survey Report (SUMO 2023) – Part 3 of 3

Author: SUMO Survey

Document Reference: NCC/3.07.03

Version Number: 01

Date: April 2023



West Winch Housing Access Road

ES Chapter 7: Archaeology and Heritage: Appendix 3: Geophysical Survey Report (SUMO 2023) Part 3 of 3 Document Reference: ncc/3.07.03

Contents

1	Geophysical Survey Report		. 3
	1.1	Introduction	. 3

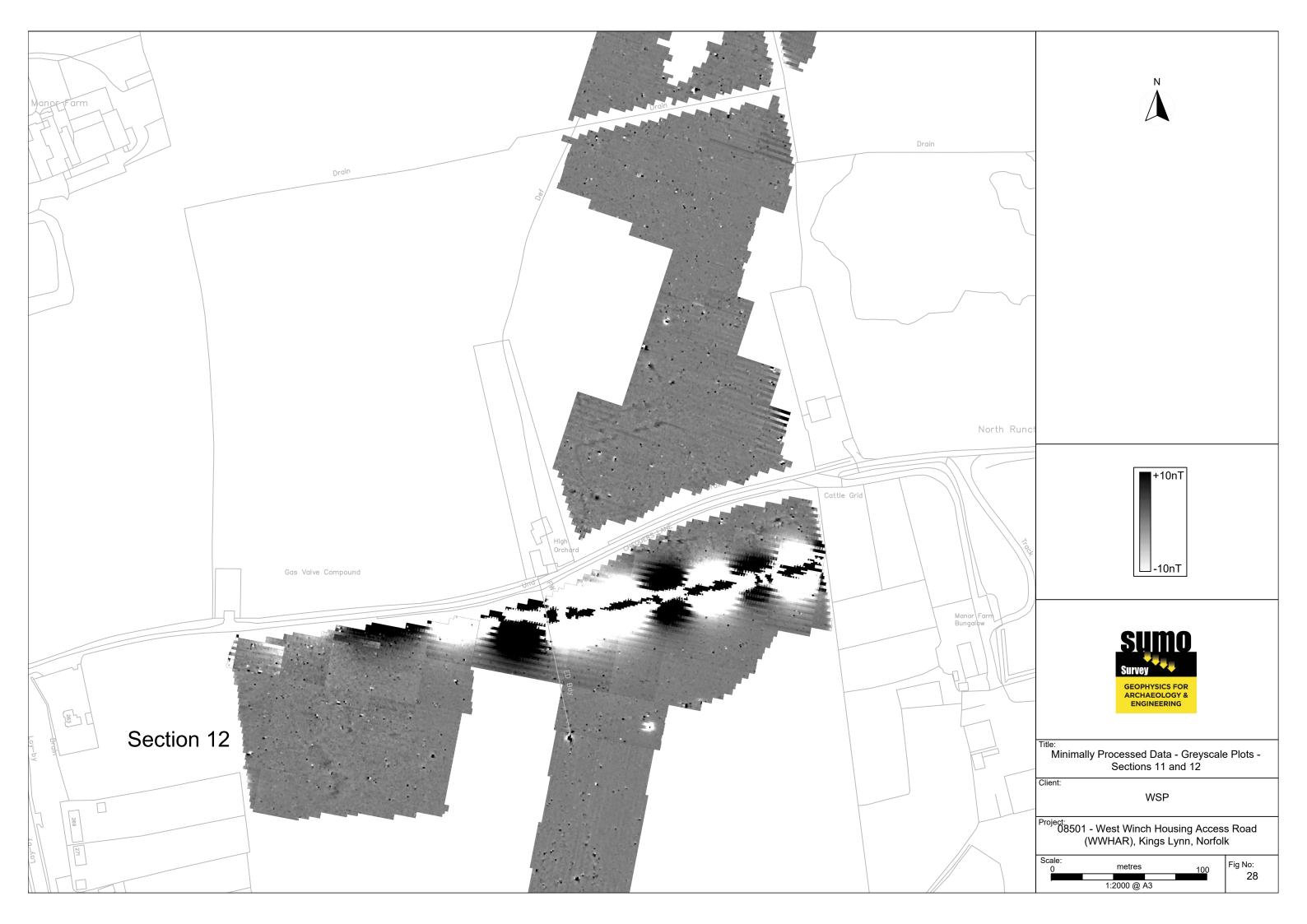


1 Geophysical Survey Report

1.1 Introduction

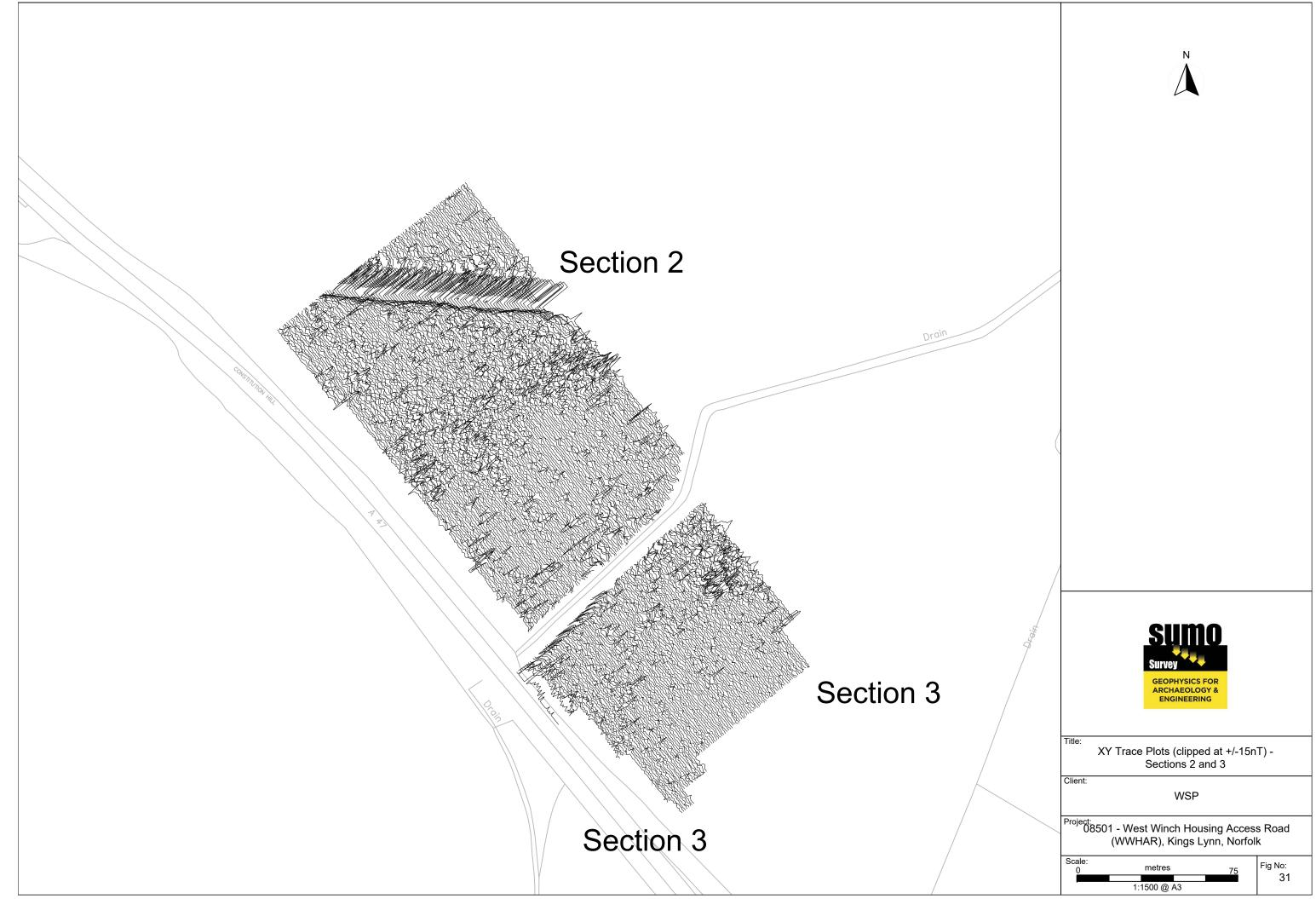
1.1.1 The following is a report of a detailed magnetometer survey undertaken in March 2023 over an area of approximately 31 hectares, of the originally proposed 38 hectares, in order to inform archaeological potential within the footprint of the scheme. The survey has identified a small number of anomalies of both probable and possible archaeological interest.













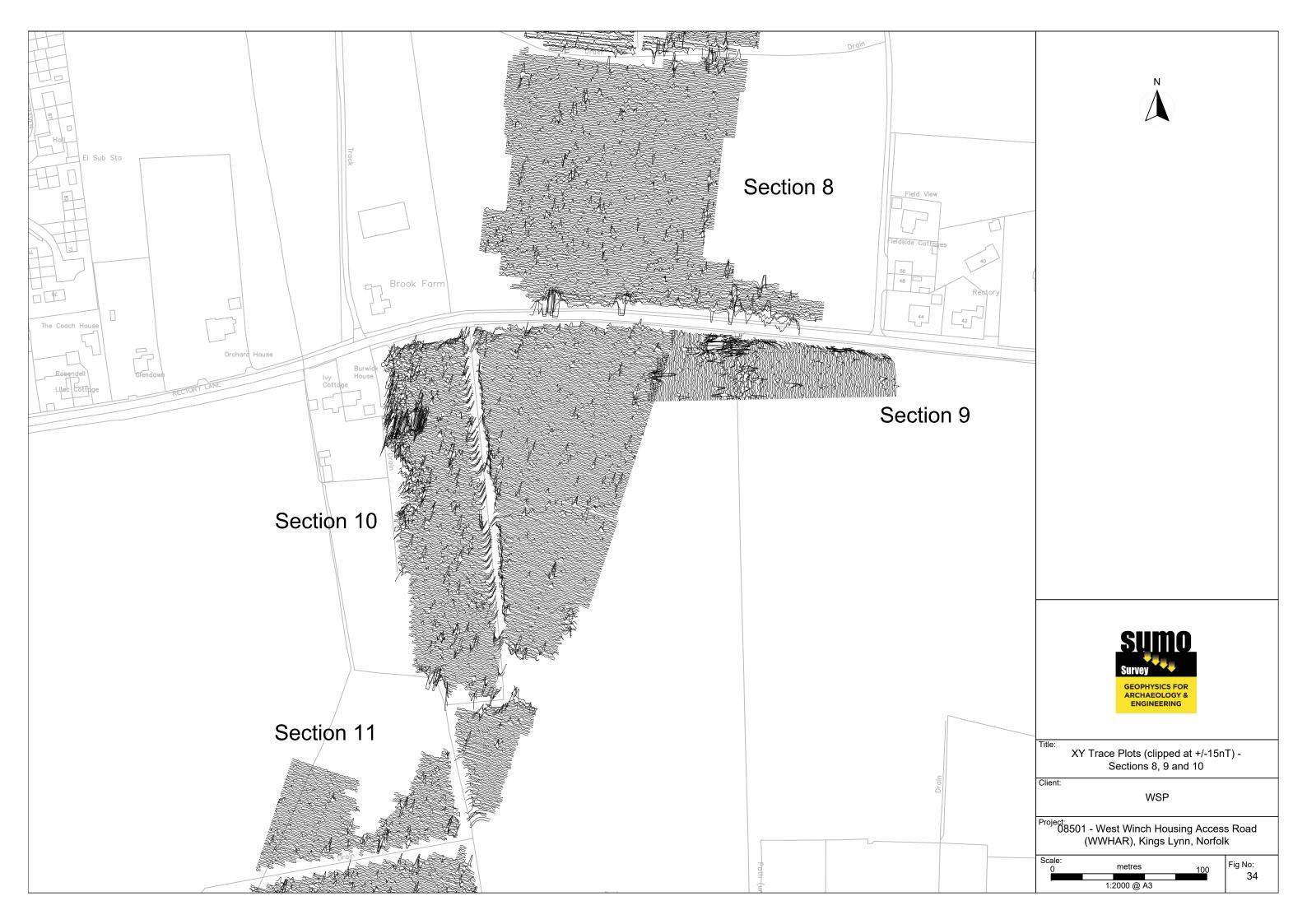


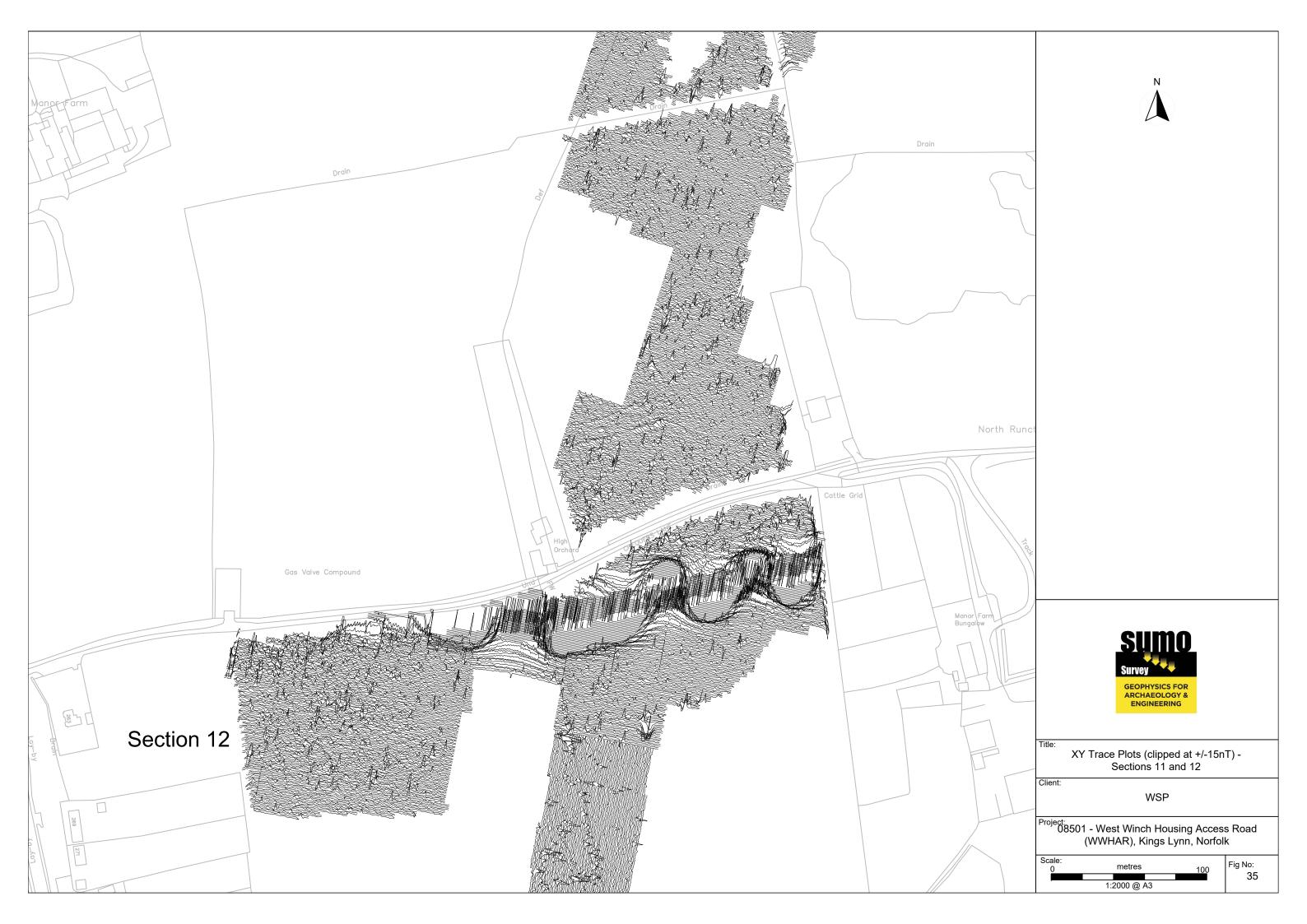






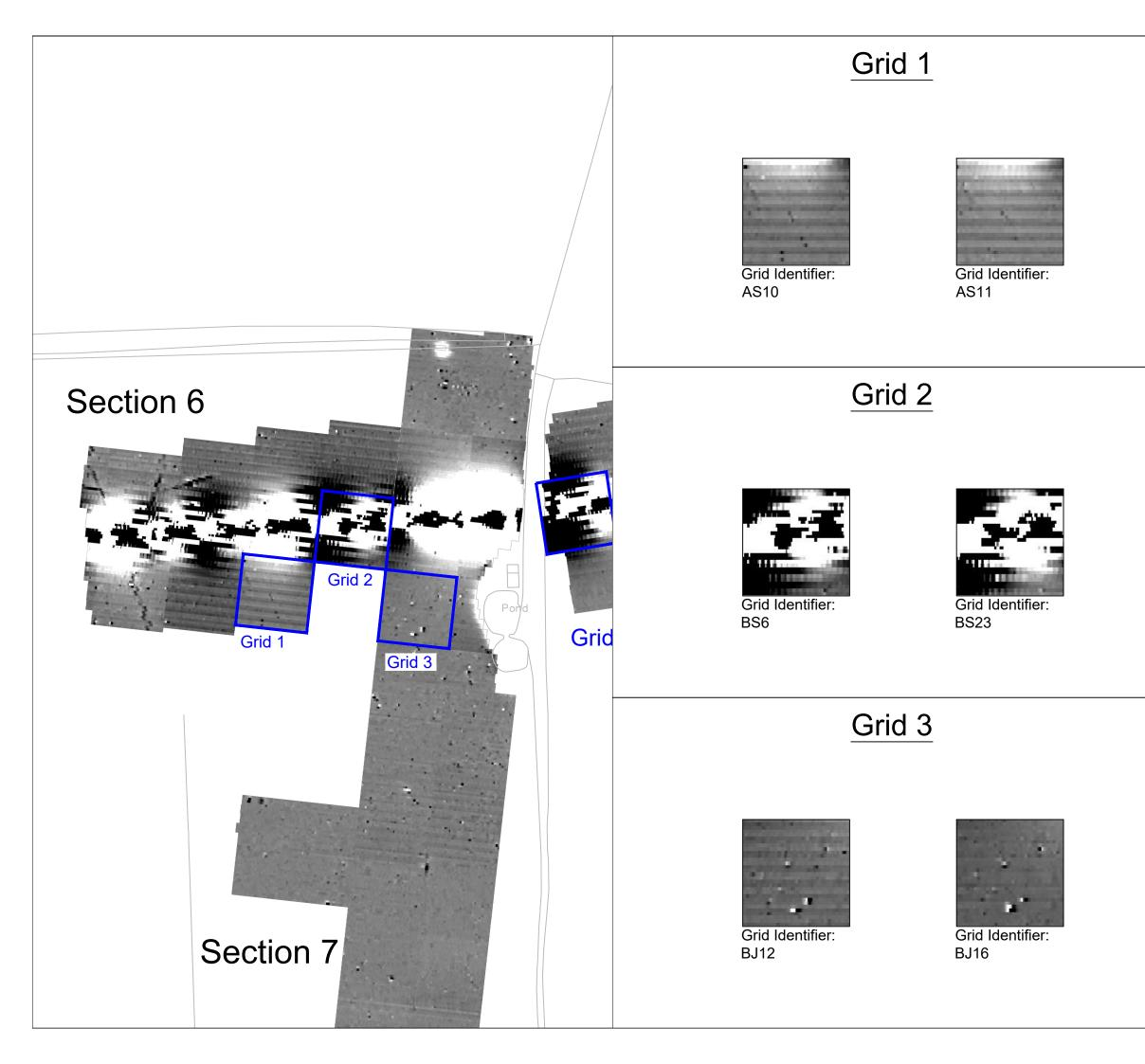


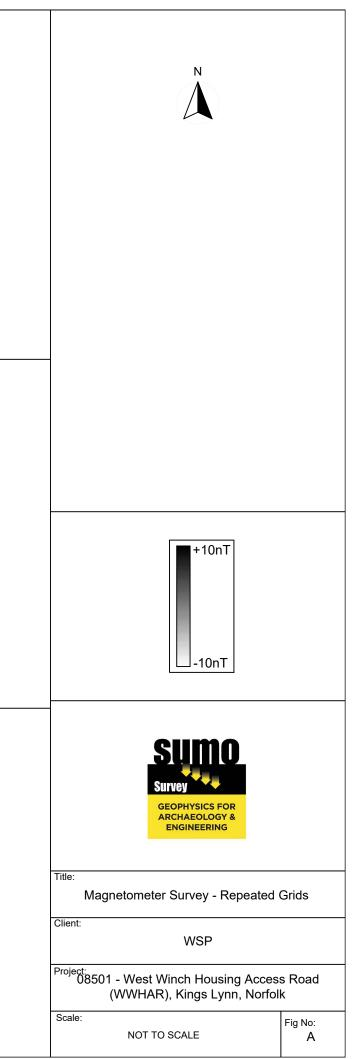


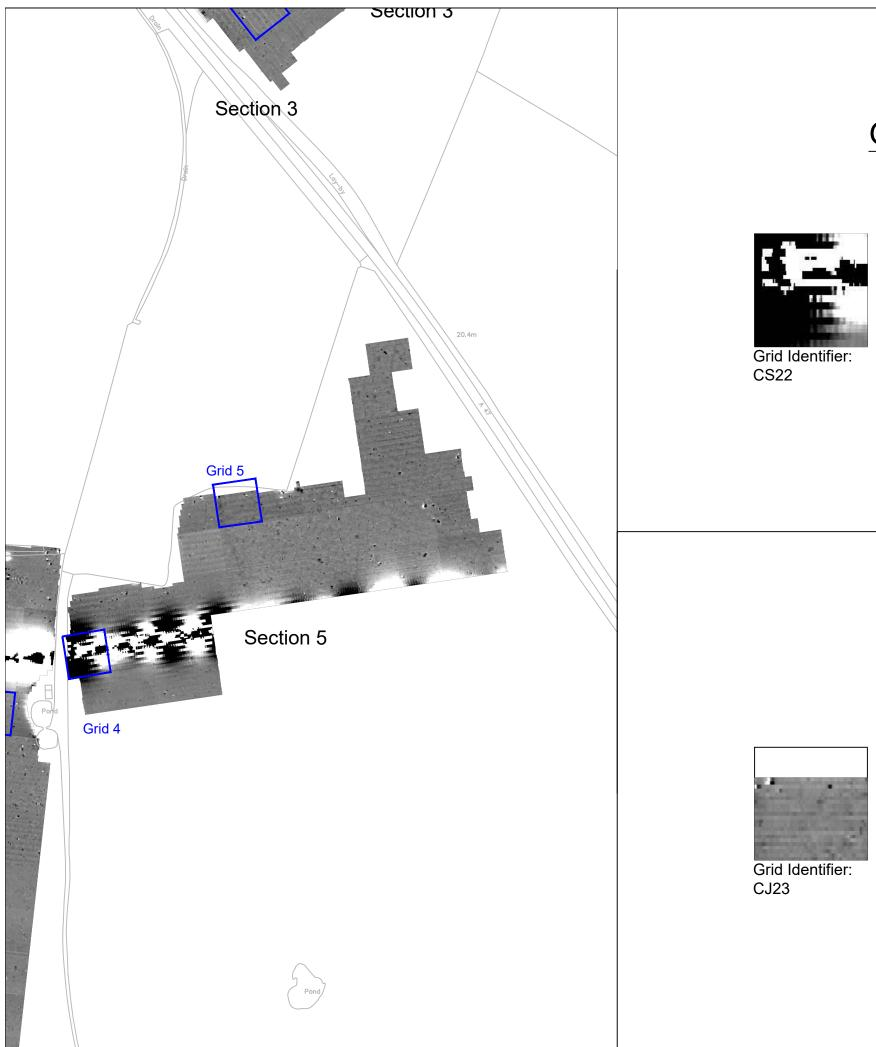














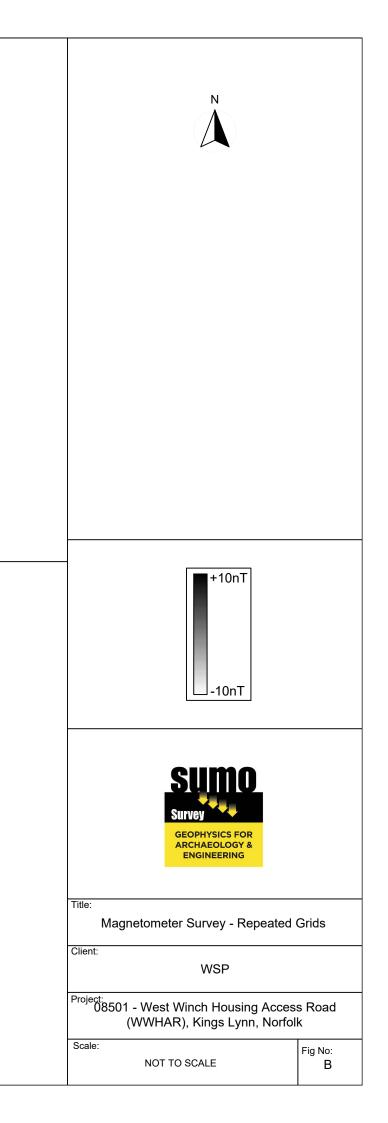
Grid 4

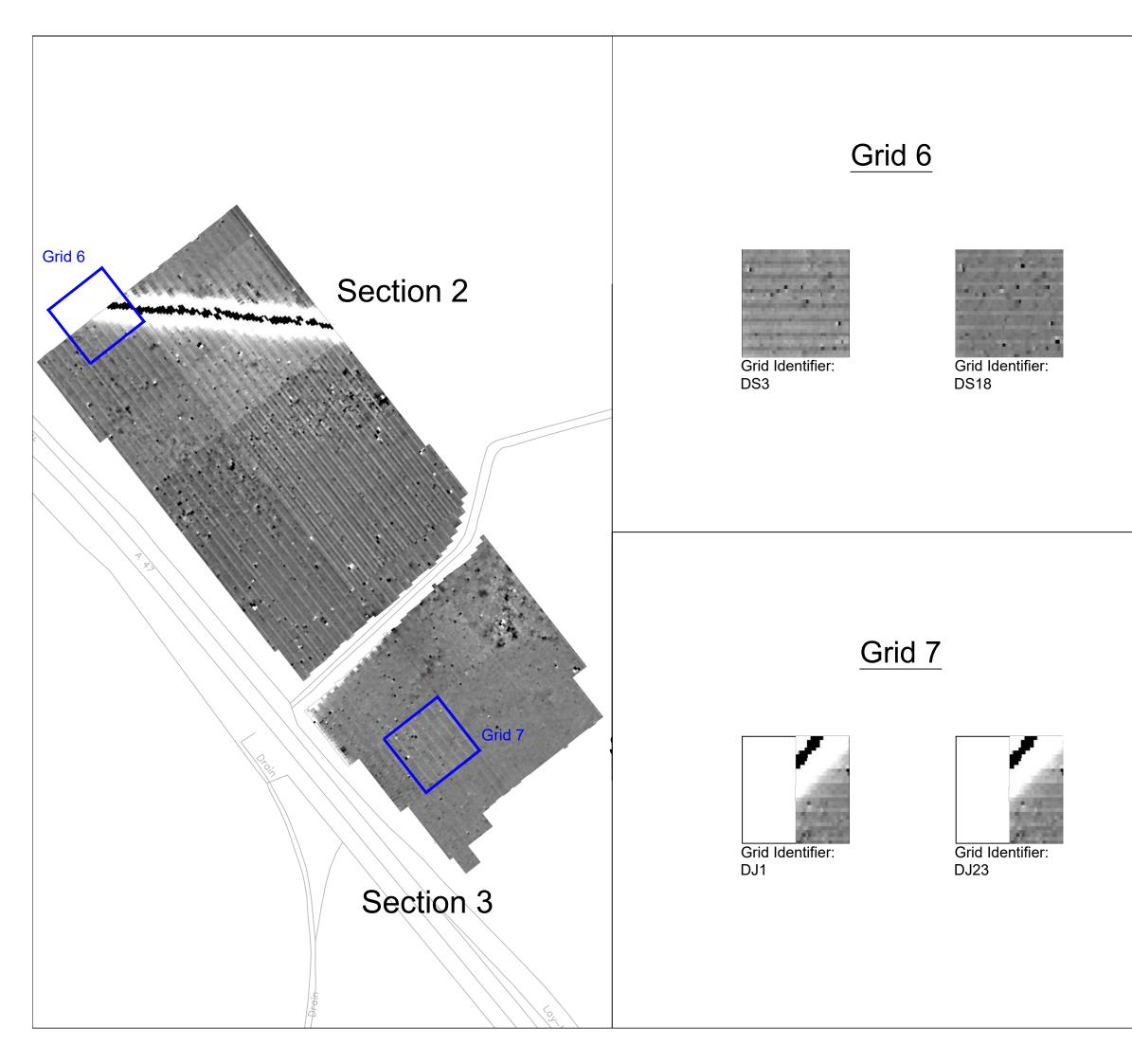


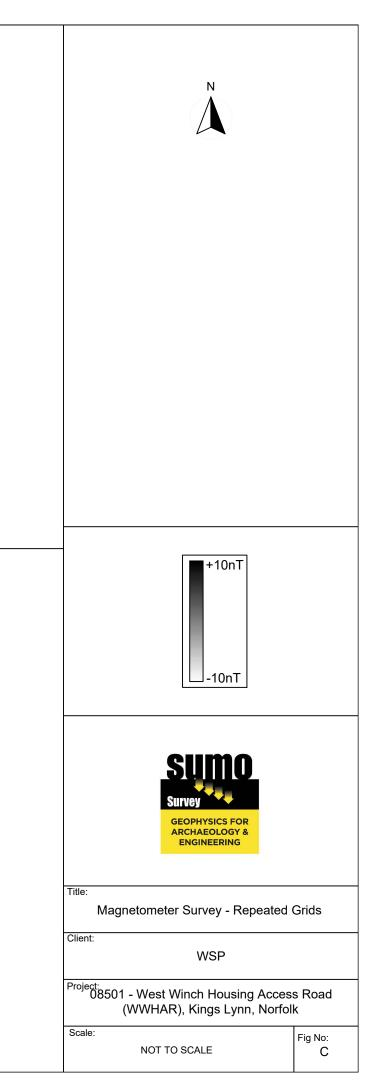
Grid 5

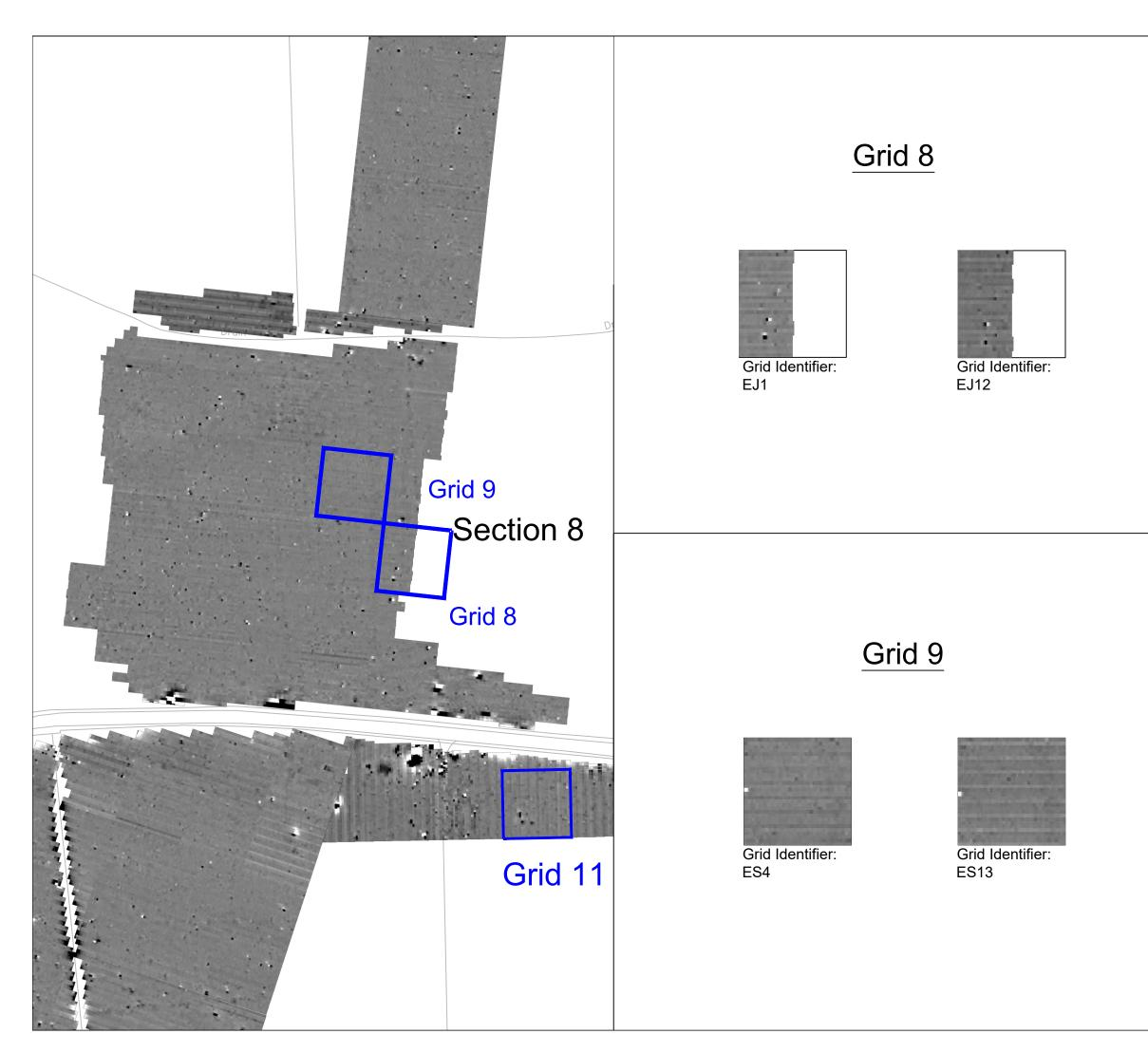


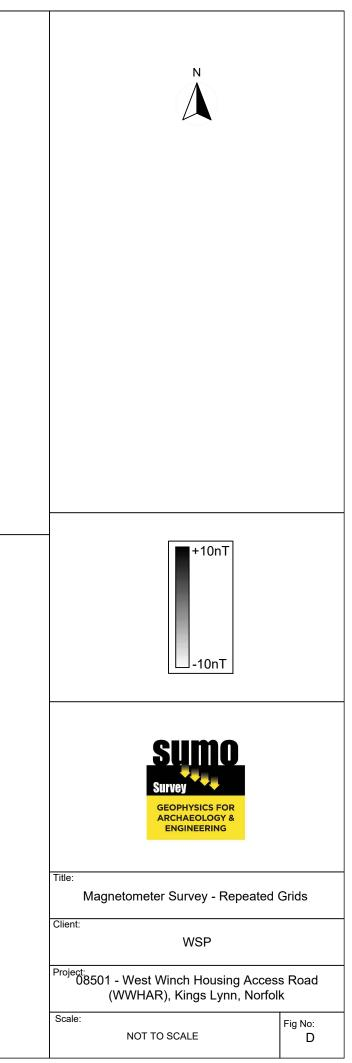
Grid Identifier: CJ6

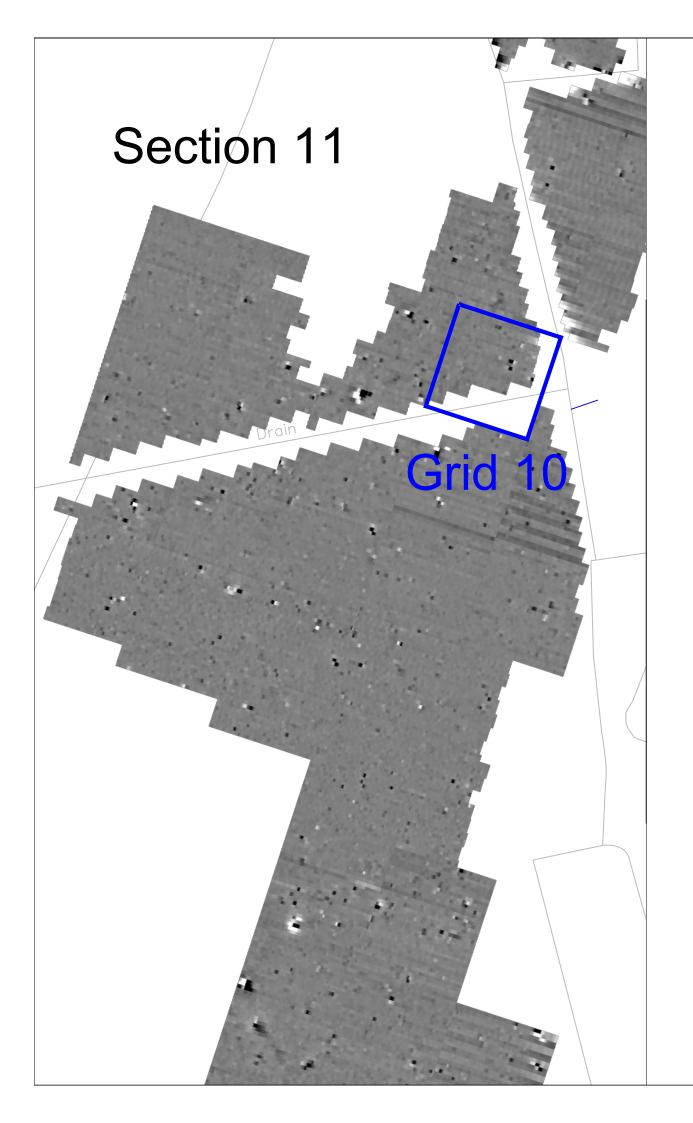














Grid 10



Grid Identifier: MO24



Grid Identifier: MO25

