

West Winch Housing Access Road, Arboricultural Impact Assessment. Appendix C: Tree Constraints Plan. Part 1 of 2

Author: WSP

Document Reference: NCC/4.04.03

Version Number: 001

Date: November 2023



Contents

1	Introduction	3
•		Ì

Figures

Figure 1-1 – Tree Constraints Plan – Page 1 of 18	4
Figure 1-2 – Tree Constraints Plan – Page 2 of 18	5
Figure 1-3 – Tree Constraints Plan – Page 3 of 18	6
Figure 1-4 – Tree Constraints Plan – Page 4 of 18	7
Figure 1-5 – Tree Constraints Plan – Page 5 of 18	8
Figure 1-6 – Tree Constraints Plan – Page 6 of 18	9
Figure 1-7 – Tree Constraints Plan – Page 7 of 18	10
Figure 1-8 – Tree Constraints Plan – Page 8 of 18	11
Figure 1-9 – Tree Constraints Plan – Page 9 of 18	12
Figure 1-10 – Tree Constraints Plan – Page 10 of 18	13



1 Introduction

- 1.1.1 The below figures provide supporting visual information with regards to the main text of **Appendix 8.17** (Arboricultural Impact Assessment (AIA))
- 1.1.2 The figures all include the outline of the Proposed Scheme, the Proposed Scheme boundary and locations of surveyed arboricultural features. Locations of arboricultural features are sequentially presented in a general south to north direction with each figure.
- 1.1.3 The figures all include the extents of tree canopy and Root Protection Area are shown for each surveyed arboricultural feature.
- 1.1.4 Figures 1-11 to 1-18 are included in part 2 of this document.



Figure 1-1 – Tree Constraints Plan – Page 1 of 18

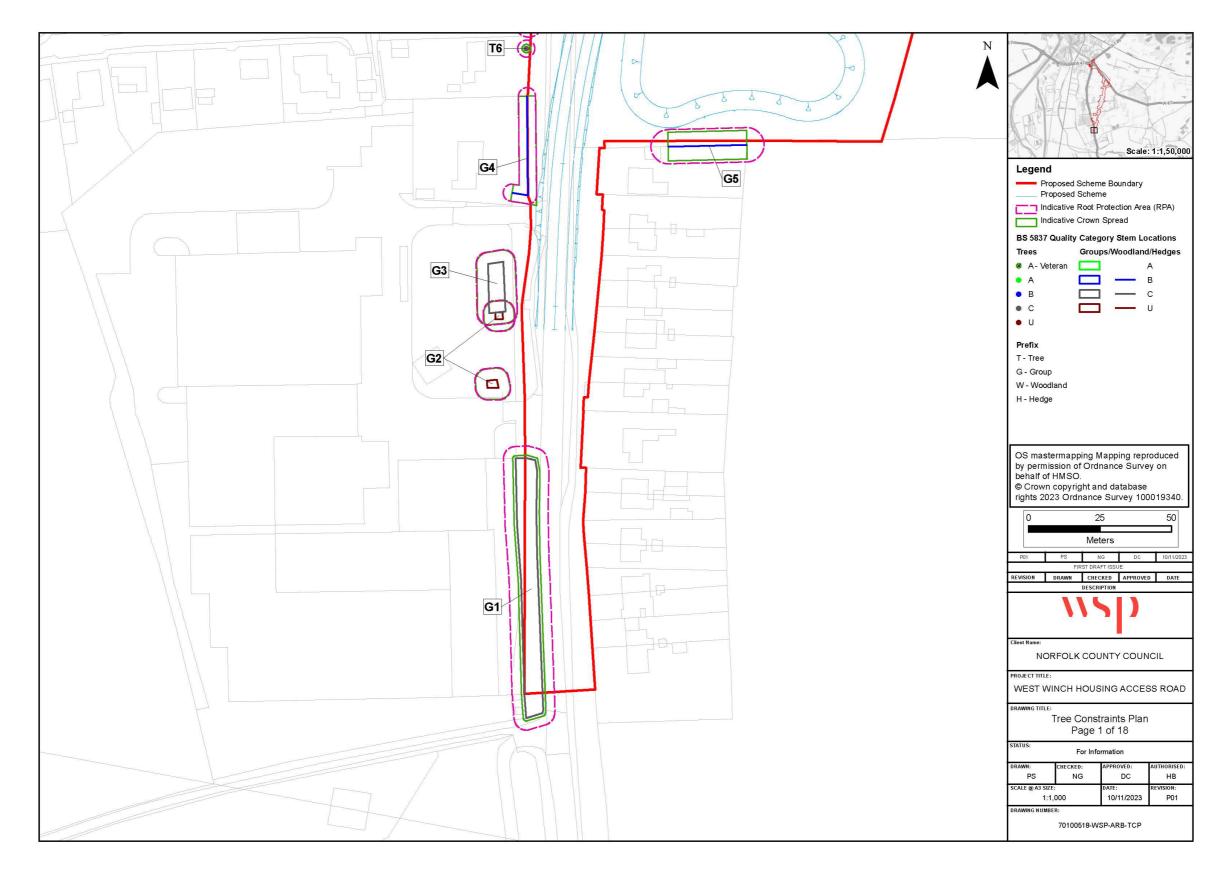
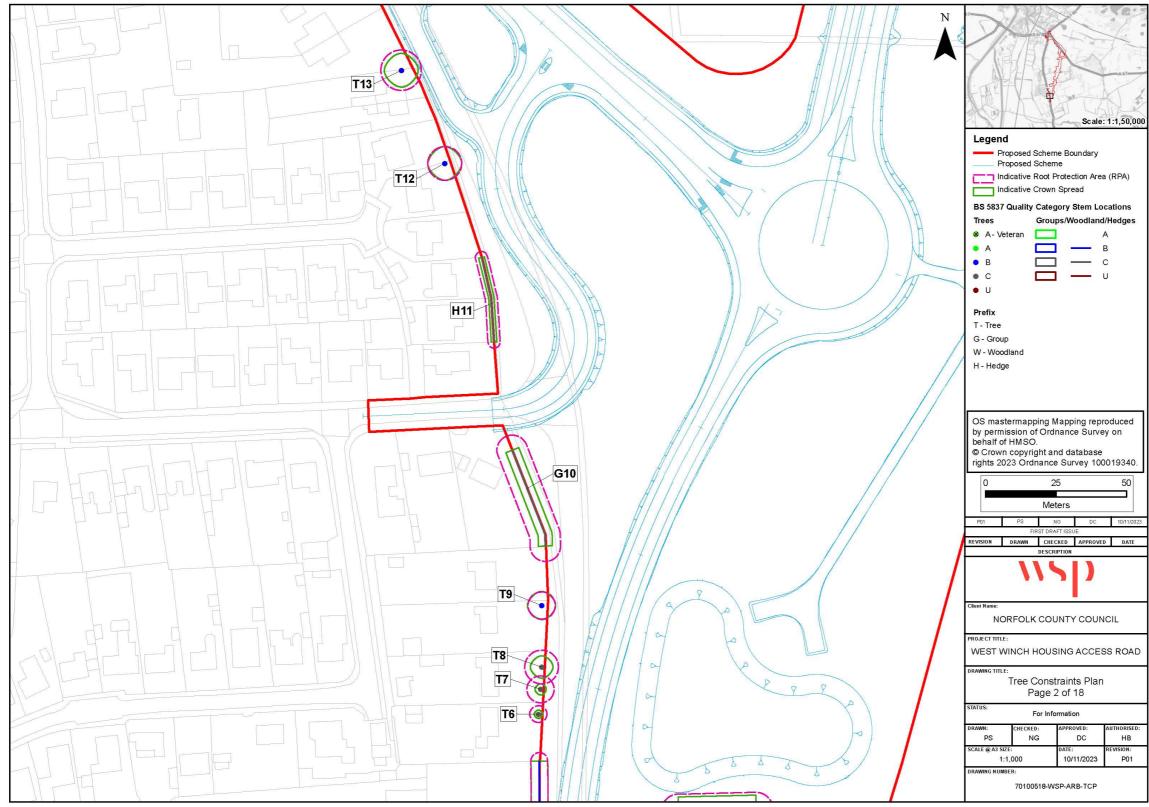




Figure 1-2 – Tree Constraints Plan – Page 2 of 18

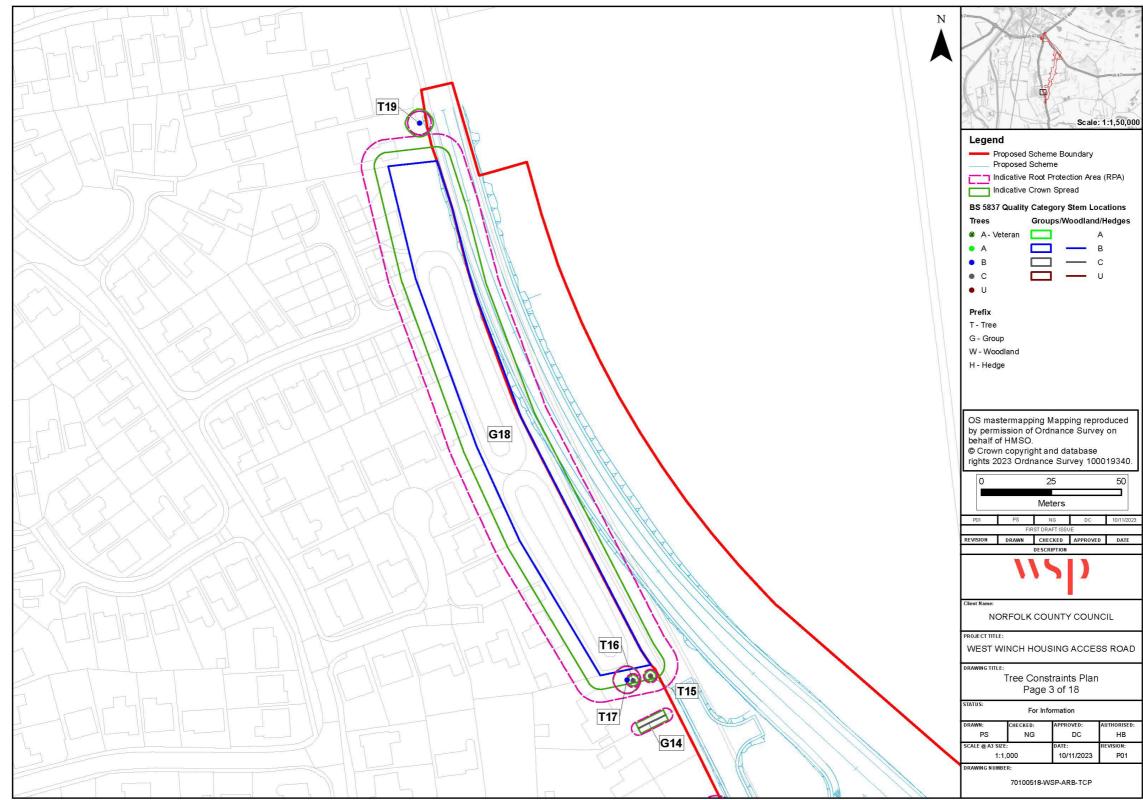


land/Hedges	
A	
в	
- C	
- U	
reproduced	
urvey on	
ase 100019340.	
100010040.	
50	
DC 10/11/2023	
ROVED DATE	
DUNCIL	
CESS ROAD	
Plan	
	1

6	AUTHORISED:
	НВ
	REVISION:
023	P01
СР	
UP.	



Figure 1-3 – Tree Constraints Plan – Page 3 of 18



	160
А	
D	

C
0

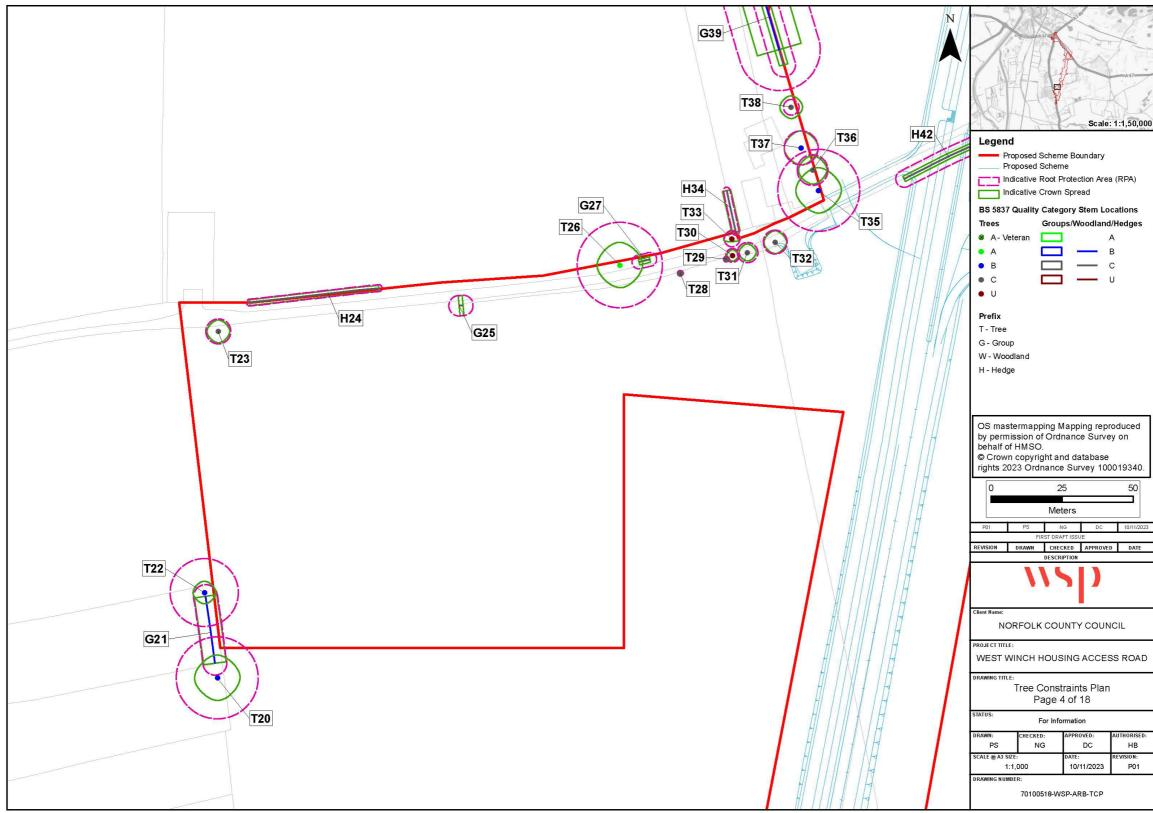
U	

produced vey on	
e 00019340.	
50	
10/11/2023	
VED DATE	
VED DATE	
INCIL	
ESS ROAD	
in	

	AUTHORISED: HB
	REVISION:
3	P01
0	



Figure 1-4 – Tree Constraints Plan – Page 4 of 18

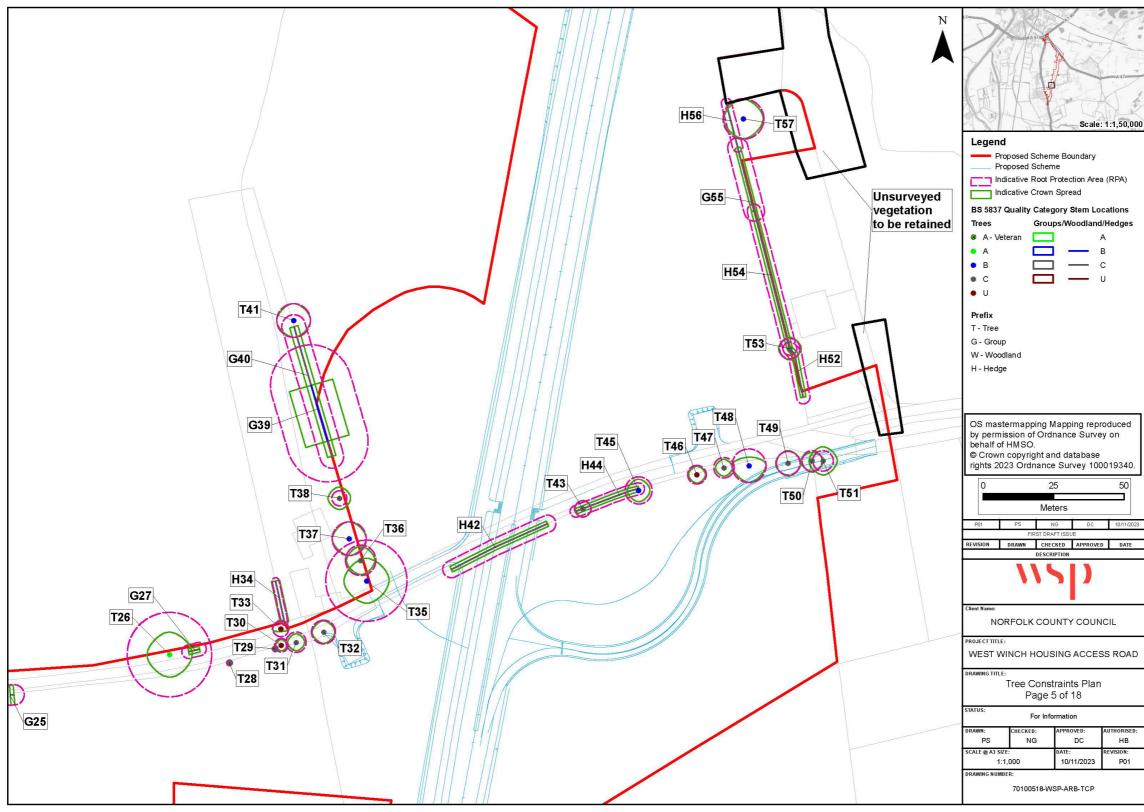


В С U
ng reproduced Survey on abase ey 100019340.
50
DC 10/11/2023
DC 10/11/2023 APPROVED DATE
APPROVED DATE
COUNCIL
APPROVED DATE

DC	НВ
	REVISION:
1/2023	P01
В-ТСР	



Figure 1-5 – Tree Constraints Plan – Page 5 of 18



n Loca	ations
land/H	ledges
А	
в	
- c	
- U	
Ŭ	
	duced
urvey	on
ase	
	19340.
	50
DC	10/11/2023
ROVED	DATE
KOVED	DAIL
DUNC	11
JUNU	



Figure 1-6 – Tree Constraints Plan – Page 6 of 18

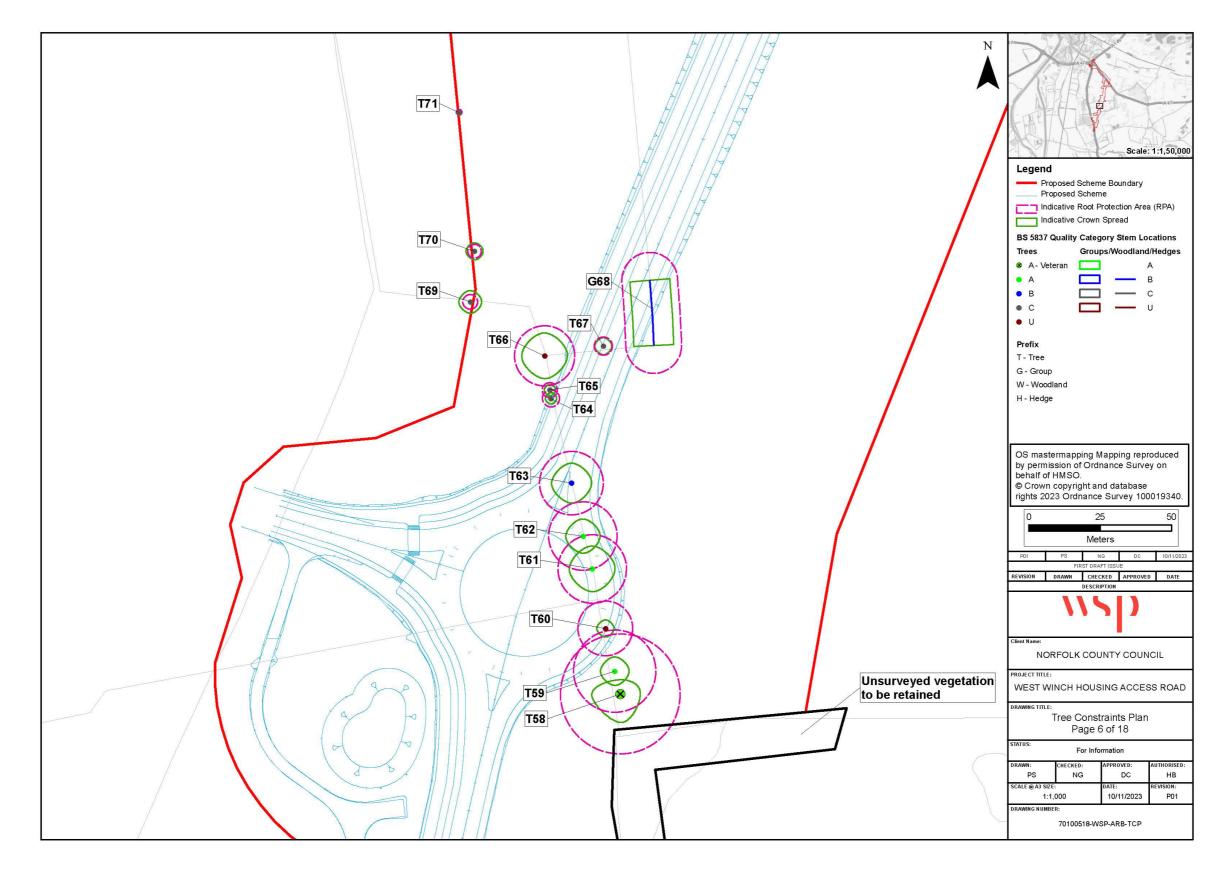




Figure 1-7 – Tree Constraints Plan – Page 7 of 18

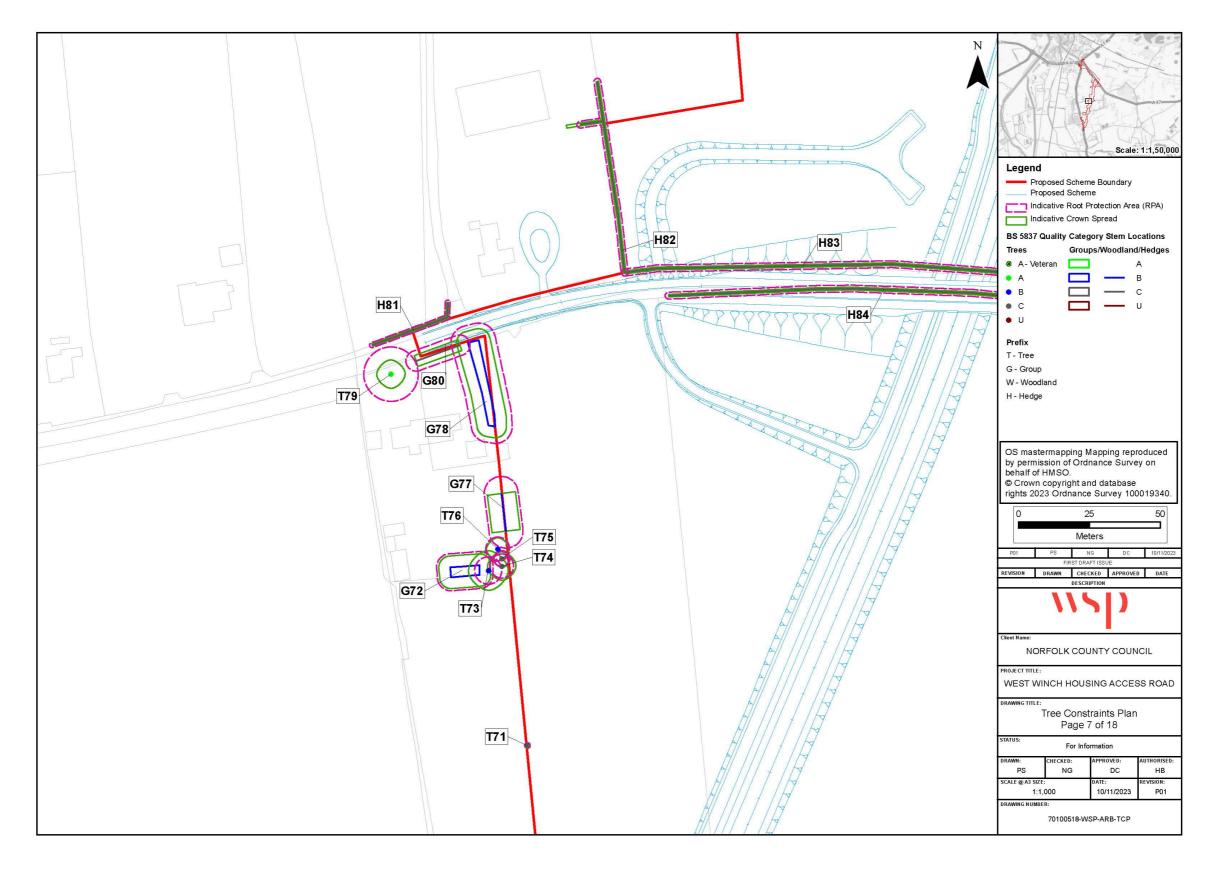
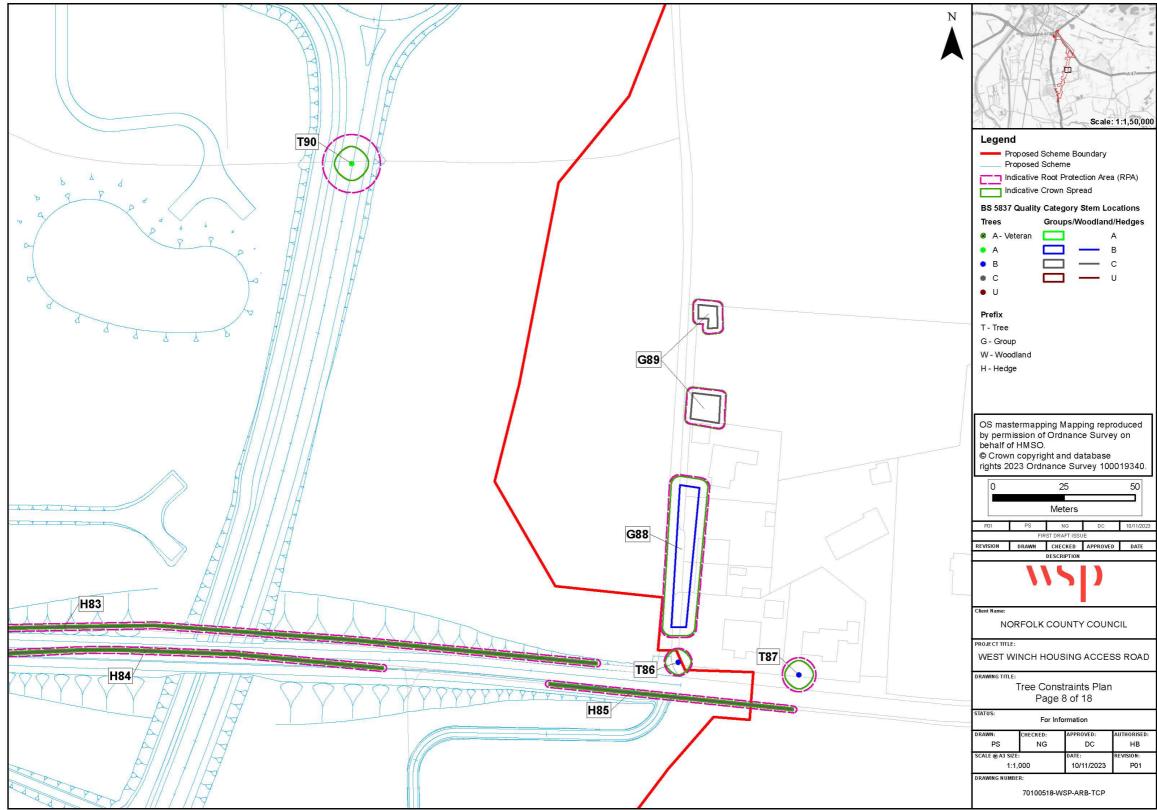




Figure 1-8 – Tree Constraints Plan – Page 8 of 18



odland/Hedges
A
в
— c
— U
- 0
ng reproduced
e Survey on
ta ha a a
tabase /ey 100019340.
/ey 100019340.
50
501
50
DC 10/11/2023
DC 10/11/2023 E APPROVED DATE
DC 10/11/2023
DC 10/11/2023 E APPROVED DATE
DC 10/1/2023 APPROVED DATE
DC 10/11/2023 E APPROVED DATE
DC 10/1/2023 APPROVED DATE
DC 10/1/2023 APPROVED DATE
DC 10/1/2023 APPROVED DATE
DC 10/1/2023 APPROVED DATE
DC 10/1/2023 APPROVED DATE

VED: DC	AUTHORISED: HB
1/2023	REVISION: P01
B-TCP	



Figure 1-9 – Tree Constraints Plan – Page 9 of 18

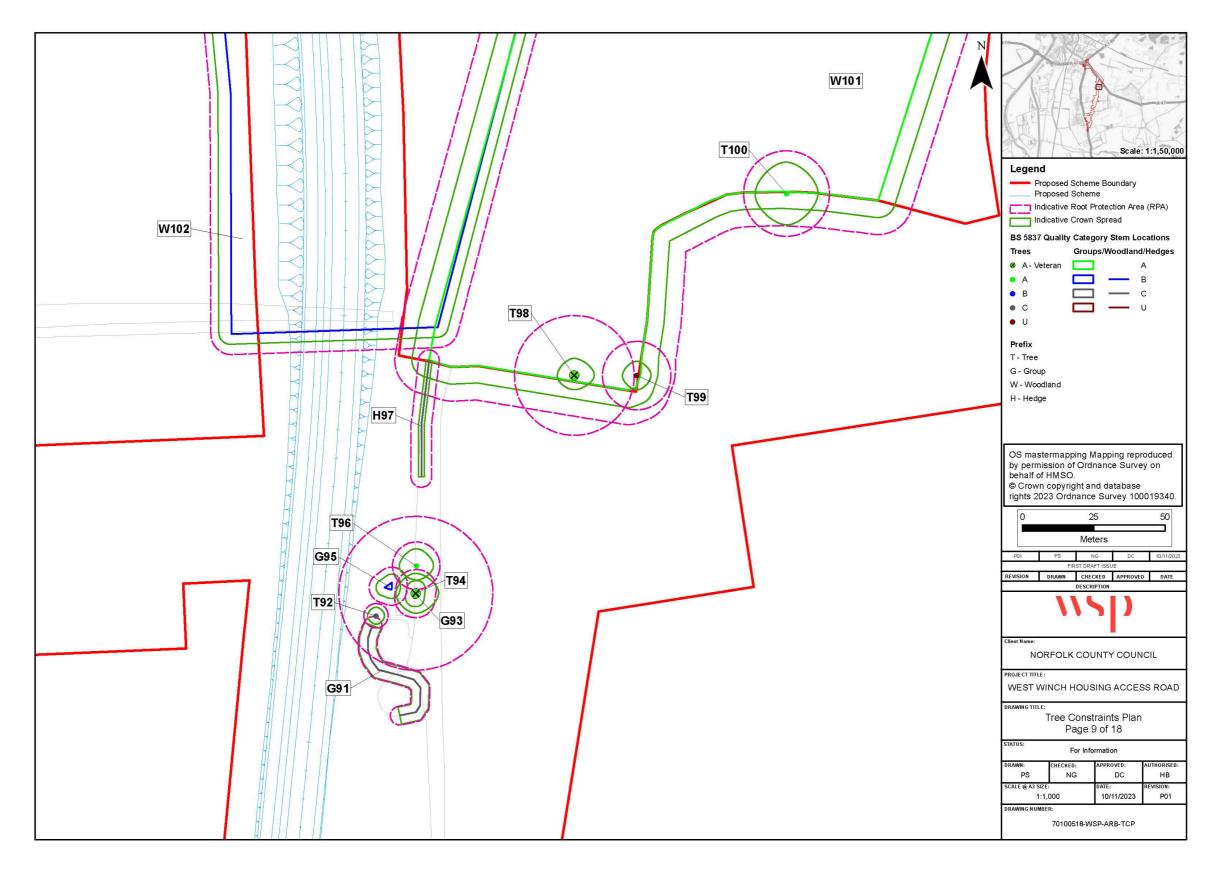




Figure 1-10 – Tree Constraints Plan – Page 10 of 18

